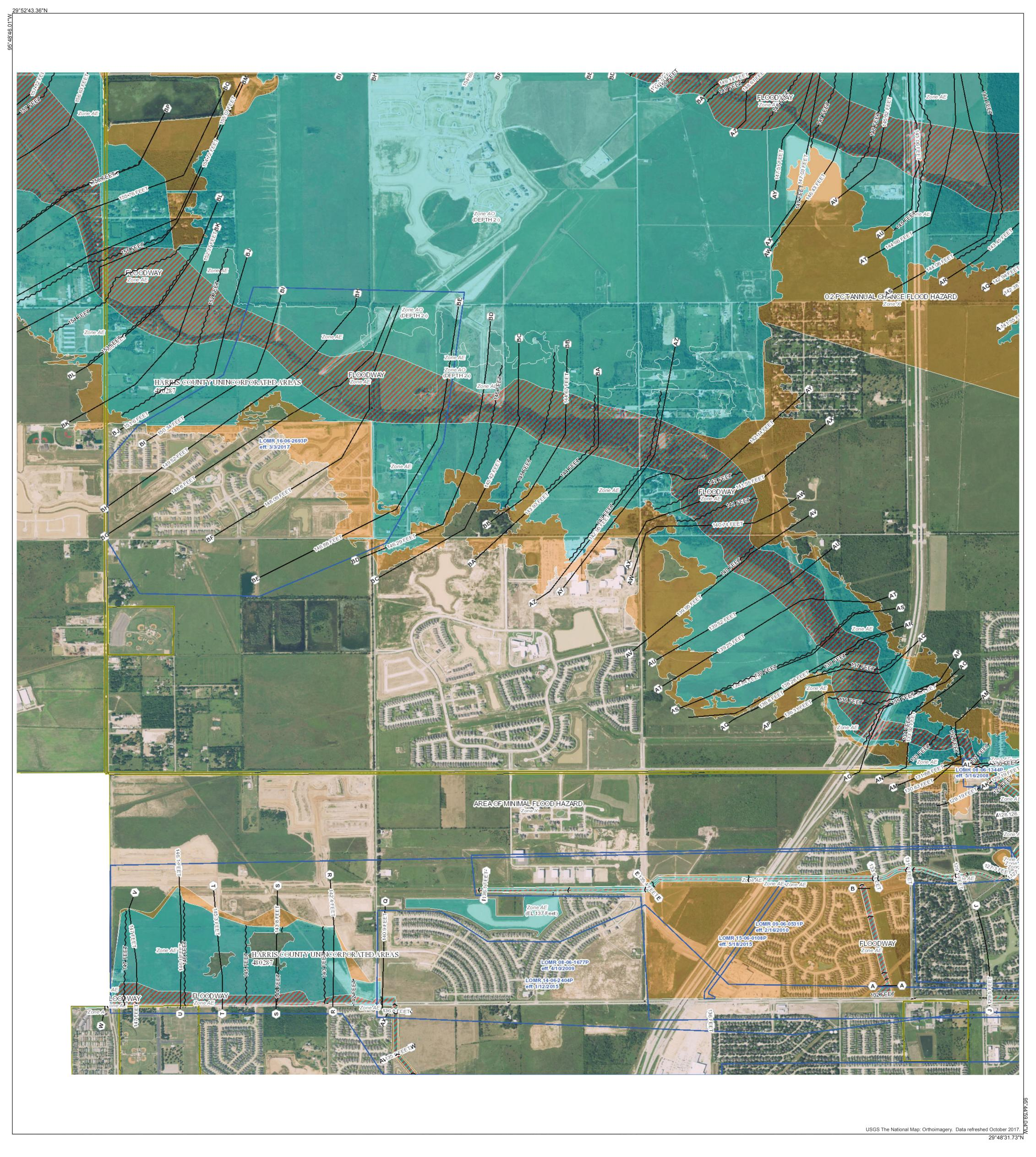
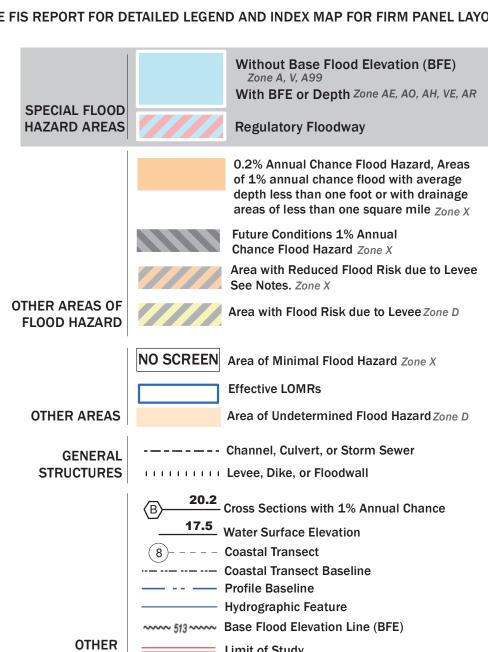
#### HARRIS COUNTY MUNICIPAL UTILITY DISTRICT NO. 449 Annexation of 471.99 Acres and 17.22 Acres of Land (Key Map Page No. 445 A,B,C,D,E,F,G,H) BECKENDORF <u>FOXBE</u>ND SCH00l FLINTLOCK SADDLEWOOD MAPLEWOOD STOCKDICK - HOCKLEY CUTOFF WILLOWWOOD SANDSPOINT South Mayde H.C.M.U.D. $C_{reek}$ NO. 449 KATY STOCKDICK SCHOOL ROAD ROAD CIT HOUSTON PORTER CLAY ROAD LIMIT HOUSTON CITY 471.99 ACRES \_17.22 **ACRES** ESTLAND CR BREEZY HIL MORTON ROAD ULTRA LIGHT BRAFFERTON POWELL HOUSE STRATFORD HOUSE GUSTON HALL GUARDSMAN TOWNBALL VICINITY MAP N.T.S.



#### FLOOD HAZARD INFORMATION

SEE FIS REPORT FOR DETAILED LEGEND AND INDEX MAP FOR FIRM PANEL LAYOUT



Limit of Study

Jurisdiction Boundary

**FEATURES** 

# **NOTES TO USERS**

listed above.

For information and questions about this Flood Insurance Rate Map (FIRM), available products associated with this FIRM, including historic versions, the current map date for each FIRM panel, how to order products, or the National Flood Insurance Program (NFIP) in general, please call the FEMA Map Information eXchange at 1-877-FEMA-MAP (1-877-336-2627) or visit the FEMA Flood Map Service Center website at http://msc.fema.gov. Available products may include previously issued Letters of Map Change, a Flood Insurance Study Report, and/or digital versions of this map. Many of these products can beordered or obtained directly from the website.

Communities annexing land on adjacent FIRM panels must obtain a current copy of the adjacent panel as well

as the current FIRM Index. These may be ordered directly from the Flood Map Service Center at the number

For community and countywide map dates refer to the Flood Insurance Study Report for this jurisdiction.

To determine if flood insurance is available in this community, contact your Insurance agent or call the National Flood Insurance Program at 1-800-638-6620.

Basemap information shown on this FIRM was provided in digital format by USDA, Farm Service Agency (FSA). This information was derived from NAIP, dated April 11, 2018.

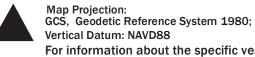
This map was exported from FEMA's National Flood Hazard Layer (NFHL) on 7/2/2018 12:48:54 PM and does not reflect changes or amendments subsequent to this date and time. The NFHL and effective information may change or become superseded by new data over time. For additional information, please see the Flood Hazard Mapping Updates Overview Fact Sheet at https://www.fema.gov/media-library/assets/documents/118418

This map complies with FEMA's standards for the use of digital flood maps if it is not void as described below.

This map image is void if the one or more of the following map elements do not appear: basemap imagery, flood zone labels, legend, scale bar, map creation date, community identifiers, FIRM panel number, and FIRM effective

The basemap shown complies with FEMA's basemap accuracy standards

# **SCALE**



For information about the specific vertical datum for elevation features, datum conversions, or vertical monuments used to create this map please see the Flood Insurance Study(FIS) Report for your community at https://msc.fema.gov

1 inch = 1,000 feet				1:12,000		
0	500 1,0	000	2,000	3,000	4,000 Feet	
				Meters	1 661	
0	105 210	420	630	840		



### NATIONAL FLOOD INSURANCE PROGRAM

HARRIS COUNTY, TEXAS AND INCORPORATED AREAS

FLOOD INSURANCE RATE MAP

PANEL 585 OF 1105

١	е	I	C	01	nt	a	in	S:	
						_\	,		

i and contains.		
COMMUNITY	NUMBER	PANEL
CITY OF KATY TEXAS	480301	0585
HARRIS COUNTY UNINCORPORATED AREAS	480287	0585
TEXAS CITY OF HOUSTON	480296	0585

MAP NUMBER 48201C0585L EFFECTIVE DATE 06/18/2007

